
# Management of Giant Canada Geese in South Dakota





SOUTH DAKOTA DEPARTMENT OF GAME, FISH AND PARKS PIERRE, SOUTH DAKOTA

**WILDLIFE DIVISION REPORT 2021-03** 

**MARCH 2021** 

This supportive document provides information for the "South Dakota Giant Canada Goose Action Plan" which provides management guidance for the SDGFP staff and Commission and can be found at <a href="https://gfp.sd.gov/management-plans/">https://gfp.sd.gov/management-plans/</a>. Updates will occur when information is made available or as needed.

#### **ACKNOWLEDGEMENTS**

Supportive Document Coordinator – Rocco Murano, Senior Waterfowl Biologist, South Dakota Department of Game, Fish and Parks (SDGFP).

SDGFP staff that provided data, edits and reviews to the Management of Giant Canada Geese in South Dakota –Nathan Baker, Josh Delger, Jacquie Ermer, Keith Fisk, Mark Grovijahn, Corey Huxoll, Trenton Haffley, Tom Kirschenmann, Mark Norton, Tim Olson, Taniya Bethke and Chad Switzer.

All text and data contained within this document are subject to revision for corrections, updates and data analyses.

#### **Recommended Citation:**

South Dakota Department of Game, Fish and Parks. 2021. Management of Giant Canada Geese in South Dakota. Completion Report 2021-03. South Dakota Department of Game, Fish and Parks, Pierre, South Dakota, USA.

#### **TABLE OF CONTENTS**

ACKNOWLEDGEMENTS	ii
TABLE OF CONTENTS	iii
LIST OF TABLES	v
LIST OF FIGURES	vi
LIST OF APPENDICES	vii
LIST OF ACRONYMS	viii
EXECUTIVE SUMMARY	ix
INTRODUCTION	1
HISTORICAL BACKGROUND	1
GIANT CANADA GOOSE RESEARCH IN SOUTH DAKOTA	2
CURRENT MANAGEMENT SURVEYS AND MONITORING	4
USFWS May Waterfowl Breeding Habitat and Population Survey	5
South Dakota Game, Fish, and Parks Harvest Survey	8
Migratory Bird Parts Collection Survey	10
Central Flyway Canada Goose Banding Program	11
CITIZEN INVOLVMENT AND PUBLIC OUTREACH	
Canada Goose Stakeholder Group	13
Public Meetings	14
Social Media	14
POPULATION MANAGMENT	16
Population Status	18
Harvest and Season Structure	18
HUNTING OPPORTUNITY	22
DAMAGE MANAGMENT	22
SDGFP Goose Depredation Management Program	24
HUNTING ACCESS	31
HABITAT	32
COOPERATIVE MANAGEMENT	33
PUBLIC OUTREACH	34
LITERATURE CITED	35
APPENDIX	47

#### **LIST OF TABLES**

Table 1.	All seasons Canada goose harvest survey summary, 2006-2019	8
Table 2.	August Management Take Canada goose harvest survey summary, 2010- 2015	9
Table 3.	Early Fall Canada goose harvest survey summary, 2005-2019	9
Table 4.	Central Flyway all season harvest for large Canada geese, 1999-2018	. 10
Table 5.	Central Flyway Canada goose age ratios, 1999-2018	. 11
Table 6.	South Dakota giant Canada geese banded, recovery rates, and harvest rates, 2012-2019	. 12
Table 7.	South Dakota Canada goose spring population index (three-year averages), 1998-2019	. 17
Table 8.	Canada goose management decision table	. 20
Table 9.	Early Fall Canada goose hunting seasons, 1996-2019	. 21
Table 10.	August Management Take summary, 2010-2015	. 21

#### **LIST OF FIGURES**

Figure 1.	South Dakota strata included in the USFWS May waterfowl breeding habitat and population survey	6
Figure 2.	South Dakota Canada goose spring population index (three-year averages), 1998-2019.	16
Figure 3.	Annual Canada goose depredation expenditures for fiscal years 2000-2020	29
Figure 4.	Requests for depredation service versus Canada goose yearly spring population index, 2006-2020	30
Figure 5.	Special state Canada goose permit activities, 2000-2020	30

#### **LIST OF APPENDICES**

Appendix A.	Canada goose management stakeholder group	. 39
Appendix B.	2020 goose hunting units	. 41
Appendix C.	Aerial photo illustrating Canada goose depredation around a wetland. Yellow arrows identify areas of crop damage	. 42
Appendix D.	Special state Canada goose permit	. 43
Appendix E.	Electric fence successfully protecting a soybean field	. 44
Appendix F.	Small grain buffer strip between a soybean field and wetland	. 45
Appendix G.	Propane cannon used to haze geese away from a soybean field	. 46
Appendix H.	Administrative Flyway boundaries	. 47

#### **LIST OF ACRONYMS**

AMT August Management Take

BPOP Breeding Population and Habitat Survey
CREP Conservation Reserve Enhancement Program

DOW Division of Wildlife
GPA Game Production Area
GPS Global Positioning System

EF Expansion Factor

HIP Hunter Information Program
HPAI Highly Pathogenic Avian Influenza

NAWCA North American Wetland Conservation Act
NAWMP North American Waterfowl Management Plan

NWR National Wildlife Refuge

PF Pheasants Forever

PPJV Prairie Pothole Joint Venture

SDGFP South Dakota Department of Game, Fish and Parks

TIB Total Indicated Birds

USDA United States Department of Agriculture USFWS United States Fish and Wildlife Service

VCF Visibility Correction Factor
VHF Very High Frequency

WBHPS Waterfowl Breeding Habitat and Population Survey

WDM Wildlife Damage Management

WIA Walk-In Area

#### **EXECUTIVE SUMMARY**

Giant Canada geese (*Branta canadensis maxima*) historically nested across the Midwest of the United States and the northern Great Plains of North America including South Dakota. Settlers hunted Canada geese year-round and gathered their eggs in spring. Giant Canada geese were nearly extirpated from South Dakota by 1900. In fact, many authorities believed the giant Canada goose was extinct by the 1950's. However, flocks of the birds remained in the Ft. Sisseton and Waubay National Wildlife Refuge areas of northeast South Dakota. Hanson (1965), in his book "The Giant Canada Goose" considered the birds in the Waubay area to be the "gold standard" of remaining wild giant Canada geese. Restoration efforts across its former range proved successful. Giant Canada geese provide a valuable resource for the people of South Dakota, highly sought after by South Dakota hunters and viewers alike.

The South Dakota Department of Game, Fish, and Parks (SDGFP) manage wildlife and their associated habitats for their sustained and equitable use, and for the benefit, welfare, and enjoyment of the people of South Dakota and its visitors. This supportive document provides important historical background and significant biological information to aid in the management of giant Canada geese in South Dakota. Current monitoring and management tools are presented, along with a discussion of the challenges and opportunities. This supportive document is intended to guide wildlife managers and biologists and aid the decision-making process of the Division of Wildlife and SDGFP Commission. It also serves to inform sportsmen and women, landowners, and all others interested in giant Canada goose management in South Dakota.

SDGFP's goal for giant Canada goose populations in South Dakota is to manage for maximum recreational opportunity consistent with the welfare of the population, habitat constraints, and social tolerance. The South Dakota giant Canada goose population objective (three-year average spring index) is 140,000 with an objective range of 115,000-165,000 geese. SDGFP will adjust season structure and daily bag limits to best maintain the goose population within the objective range. This population range was developed based on an analysis of past goose population data, private land depredation issues, and substantial input from a variety of stakeholders interested in goose management in South Dakota.

To achieve this population objective of 115,000-165,000 Canada geese, SDGFP will provide maximum hunting opportunity while maintaining a quality hunting experience; cooperatively work with private landowners to reduce Canada goose depredation to growing crops; provide the public with quality goose hunting access opportunities onto private and public lands; use federal, state, and local partnerships and programs to address Canada goose habitat issues, challenges, and opportunities; and evaluate and prioritize Canada goose research and management needs.

#### **Management of Giant Canada Geese in South Dakota**

#### INTRODUCTION

Giant Canada geese (*Branta canadensis maxima*) historically nested across the Midwest of the United States and the northern Great Plains of North America including South Dakota. European settlers hunted Canada geese year-round and gathered their eggs in spring. Giant Canada geese were nearly extirpated from South Dakota by 1900. In fact, many authorities believed the giant Canada goose was extinct by the 1950's. However, flocks of the birds remained in the Ft. Sisseton and Waubay National Wildlife Refuge (NWR) areas of northeast South Dakota. Hanson (1965), in his book "The Giant Canada Goose" considered the birds in the Waubay area to be the "gold standard" of remaining wild giant Canada geese. Restoration efforts across its former range proved successful. Giant Canada geese provide a valuable resource, highly sought after by South Dakota hunters and viewers alike.

The South Dakota Department of Game, Fish, and Parks (SDGFP) manage wildlife and their associated habitats for their sustained and equitable use, and for the benefit, welfare, and enjoyment of the people of South Dakota and its visitors. This supportive document provides important historical background and significant biological information to aid in the management of giant Canada geese in South Dakota. Current monitoring and management tools are presented, along with a discussion of the challenges and opportunities associated with the management of this important resource into the future.

#### HISTORICAL BACKGROUND

The restoration of the giant Canada goose across its former range in the United States is one of the great conservation stories of the 20<sup>th</sup> century. Giant Canada goose restoration efforts by the SDGFP began during the 1960s. Working with sportsmen, farmers, ranchers, and the U.S. Fish and Wildlife Service (USFWS), this restoration effort emphasized the concept of a free flyer release program where 7- 8-week-old goslings were released into suitable wetland habitats. Captive goose flocks at Sand Lake NWR, Shadehill Reservoir, and cooperating landowners provided birds for release into selected areas with suitable wetland habitat. The first release was completed in 1967 in Mellette County, when 32 giant Canada geese found homes in western South Dakota. Additional releases took place from 1967-77 in other western South Dakota counties. Restoration efforts switched to eastern South Dakota counties in 1977. The total number of giant Canada geese released from 1967-98 include 4,189 in West River counties and 8,089 in East River counties (Appendix A).

Restoration strategies employed by SDGFP involved the release of 7-8-week-old goslings into suitable wetland habitat and, at a minimum, a five-year closure on Canada goose hunting in this release area. Because most Canada geese do not nest until three years of age, it was important

that sub adults were protected in these release areas. At the end of the five-year hunting moratorium, a hunting season analysis determined the most appropriate hunting strategy for a particular area. Normally a limited number of tags were issued for the release area. If the birds appeared to prosper with hunting pressure, the unit was opened to a general hunting season with harvest controlled by bag limit and season length. By 1999, nearly all of the original release areas in South Dakota were in a full framework season of 95 days with a daily bag limit of three Canada geese per hunter. In 2007, the federal framework was increased to 107 days, the maximum number of days allowed for hunting under the Migratory Bird Treaty Act. This demonstrates the success of the Canada goose restoration program in South Dakota.

As giant Canada goose populations increased during the 1980's and 1990's, conflicts with agriculture began to develop. Damage to agricultural crops, particularly soybeans, corn, and wheat increased significantly in 1995 and 1996 across eastern South Dakota. Consequently, the Department established the first ever early September Canada goose hunting season in 1996 for 10 counties in eastern South Dakota. This season was in addition to the regular Canada goose hunting season. Federal frameworks allowed a daily bag of up to five geese from September 1-15. In 2000, a three-year experimental late-September Canada goose hunting season was allowed by the USFWS for portions of eastern SD. This permitted hunting after September 15 up to the start of the regular Canada goose season. This season became operational in 2004 and is now called the Early Fall Canada goose hunting season. Beginning in 2010, an August Management Take (AMT) was implemented, allowing hunters to harvest birds outside the normal federal framework that begins on September 1. AMT is allowed by the USFWS to reduce populations of locally breeding geese in areas receiving high levels of agricultural depredation or to address issues of public safety.

In 1996, SDGFP developed an operational Wildlife Damage Management Program (WDM) designed to reduce crop damage by giant Canada geese. Management techniques available through this program to participating producers include the use of electric fences, vegetation barriers, buffer strips, food plots, hazing, as well as lethal control methods.

#### GIANT CANADA GOOSE RESEARCH IN SOUTH DAKOTA

Research on giant Canada goose populations in South Dakota began near the conclusion of goose restoration efforts in the late 1990's. Gleason (1997) conducted an analysis on 6,837 band recoveries from 26,141 Canada geese banded in South Dakota from 1955-1995. Gleason et al (2015) found that the percentage of reported bands versus banded individuals (recovery rates) for status three (normal wild) birds increased through time for both banded populations east and west of the Missouri River indicating a gradual increase in harvest of Canada geese during restoration. Recovery rates for restored (released) birds subsequently declined through time indicating that those birds were becoming a smaller proportion of the population as wild production expanded. Gleason (1997) found survival estimates for Canada geese in western South Dakota declined over time while estimates for both restored and wild Canada geese in eastern South Dakota increased as populations in eastern South Dakota expanded.

Furthermore, Gleason (1997) analyzed derivation of harvest and migration information for South Dakota giant Canada geese. While the highest percentage of Canada goose harvest (47%) occurred in South Dakota, wild birds from eastern South Dakota tended to migrate south to Nebraska and Kansas with restored birds from eastern South Dakota tending to migrate southeast to Missouri. Geese banded in western South Dakota tended to migrate in a southwestern direction to western Nebraska and Kansas. Analysis of band recoveries provided limited evidence for northerly molt movement of banded geese with <1% of direct and about 3% of indirect recoveries occurring north of South Dakota.

Giant Canada geese have been shown to select specific wetland types for breeding. Naugle (1997) used a discriminate function analysis to determine what factors influence wetland use by breeding Canada geese in eastern South Dakota. Wetlands were surveyed in 1995-1996 to identify habitat characteristics preferred by giant Canada geese. Naugle (1997) found giant Canada geese in South Dakota to be highly dependent on semi-permanent wetlands with little emergent cover. Average area of wetlands used by Canada geese (24.7ha) was much larger than unused wetlands (11.7ha) indicating a preference for larger wetlands. Nest site availability was also highly significant indicating the importance of islands and muskrat huts to nesting Canada geese.

Anderson (2005) conducted a comprehensive giant Canada goose banding and telemetry study from 2000-2004 in an attempt to gain information on vital rates for South Dakota's giant Canada geese as well as an understanding of molting and post-molt movements of Canada geese in eastern South Dakota. Anderson (2005) banded 3,839 Canada geese (1,516 adult and 2,323 goslings) during this time. Additionally, 148 adult females were fitted with very high frequency (VHF) collars and 38 adult females with satellite (GPS) collars. Anderson (2005) found an average of 45.4% of marked Canada geese made significant (> 40km) post molt movements from 2000-2003.

Timing of these movements indicated that 46.6% of marked geese made significant movements prior to the start of the September Canada goose hunting season, 42.9% moved during the first week of the September hunting season, and 9.5% moved later in the fall. Goose movements were generally in a northerly direction prior to the start and during the first week of the September hunting season (Dieter 2010b). Dieter (2009b) documented molt and post-molt migrations with VHF, satellite telemetry, and through indirect recoveries of banded geese. Locations of VHF marked breeding age females showed that 56% of non-nesting females, 81% of unsuccessful nesting females, and 19% of successful nesting females initiated a molt or postmolt migration. Anderson (2005) received 86 indirect band recoveries north of South Dakota, revealing large areas north of South Dakota used by Canada geese for molting. Anderson (2005) documented one satellite marked female Canada goose undertaking a 2,080 km molt migration to Nunavut, Canada highlighting the large area Canada geese are likely using for molting and post-molt habitat. Dieter (2010a) analyzed vital rates, derivation, and chronology of harvest from 2000-2004. Direct recoveries (bands reported during the first hunting season after banding) were recorded from eight states with 77% of direct recoveries reported from South Dakota. Indirect recoveries (bands reported after the first hunting season) occurred in 12 states and provinces with 69% reported in South Dakota. From 2000-2004, 46% of geese harvested were taken during the September hunting season. Pooled recovery rates from 2000-2004 were 0.16 for adult geese and 0.18 for young-of-year birds with an estimated harvest rate of 23%. Average annual survival across years for adults was estimated at 0.52 and 0.67 for young-of-year geese. Dieter and Anderson (2009) monitored nest initiation and success on VHF collared females. From 2000-2003, 72% of these collared females initiated a nest with 71% of those nests being successful (Dieter 2009a).

Dooley et al 2019 conducted a comprehensive survival analysis of banding data (1990-2015) in Central Flyway states, including South Dakota. Using 3 age classes (adult, subadult, and juvenile) Dooley found evidence that liberalizations can impact survival, especially on subadult cohorts, and was most effective early in implementation.

As Canada goose populations and conflicts with agricultural crops increased across South Dakota, the focus of research shifted from basic biological information to evaluating agricultural damage by Canada geese and evaluating methods to minimize this damage. Flann (1999) investigated Canada goose depredation abatement techniques including vegetative barriers and goose food plots. Alfalfa vegetative barriers proved ineffective at deterring Canada goose movements into adjacent agricultural fields while mowed wheat and barley food plots were utilized by Canada geese. Digestibility of a variety of forages including soybeans, wheat, barley, and Kentucky bluegrass were determined in captive trials with soybeans having the highest nutritive value. Radtke (2008), (Radtke and Dieter 2011) analyzed crop damage from Canada geese in eastern South Dakota. Mean damaged area for control fields was significantly higher (1.23 ha) than in fields where damage abatement techniques were employed (0.2 ha). Radtke (2008), (Radtke and Dieter 2010) found that geese selected fields close to water, with sparse vegetation allowing access to agricultural fields.

Warner (2013) evaluated several foliar sprays for use as a Canada goose grazing deterrent on soybeans. Several commercial avian deterrents were tested with anthraqinone demonstrating effective deterrence for Canada geese. Geese spent more time feeding in control fields when compared to fields sprayed with anthraqinone. Crop damage was significantly higher on control fields compared to anthraqinone treated fields (Dieter 2014). Werner et al 2019 also showed promising research for foliar applied anthraqinone on soybeans, suggesting that a 73-meter strip of chemical applied at 70% emergence can protect soybeans from Canada goose damage.

#### **CURRENT MANAGEMENT SURVEYS AND MONITORING**

Population and harvest surveys for South Dakota's giant Canada geese include the USFWS May Waterfowl Breeding Habitat and Population Survey (WBHPS), the USFWS Parts Collection Survey, the federal Hunter Information Program (HIP) survey, as well as SDGFP harvest surveys.

#### USFWS May Waterfowl Breeding Habitat and Population Survey

The USFWS WBHPS is one of the longest running wildlife surveys, becoming operational in the early 1950's. This aerial survey is conducted over 49 sampling strata in the United States and Canada of which three (strata 44, 48, and 49) occur in South Dakota (Figure 1). SDGFP uses the latest three-year average spring population index to assess the spring population relative to population management range objectives as well as guiding harvest management decisions. Three-year averages are used in lieu of annual index numbers to reduce biases associated with individual yearly survey data such as extreme weather events or observer bias.

The USFWS WBHPS occurs annually in early May. Fixed-winged aircraft fly at speeds between 90-105 mph and at low altitude, generally 100'-150' above the ground. Two observers are present, the pilot observing out the left side of the aircraft and the second observer surveying out the right side of the aircraft. Waterfowl and wetlands are surveyed up to 1/8 mile (660') from the aircraft. Observers record observations on laptop computers which are georeferenced via the aircraft's global positioning (GPS) system. Each transect line is divided into 18-mile segments. Within each segment 4.5 square miles are surveyed. Due to the timing of the survey and breeding behavior of Canada geese, any lone (single) goose is counted as a pair (two birds). This is done because nesting female geese are difficult to observe from an aircraft. If a pair is observed, they are counted as two birds. Any group of three or more (up to 45) is counted as "face value". Larger groups are excluded from the survey and are assumed to be either nonbreeding flocks or migrating geese.




Figure 1. South Dakota strata included in the USFWS May waterfowl breeding habitat and population survey transects.

#### Example:

Below is an example of how geese are counted within a strata segment:

3 Ione (single) Canada geese: 3x2=6 4 pair Canada geese: 4x2=8 A group of 7 Canada geese: 7

The total indicated birds (TIB) for this single segment is (3x2) + (4x2) + 7 = 21.

Now in order to figure out the spring breeding population (BPOP) index for the whole Stratum, we need to know the expansion factor (EF) and the visibility correction factor (VCF).

In Strata 48 for example, there are 70 segments. 70 segments x 4.5 square miles per segment = 315 square miles. There are 24,587 square miles within the boundary of Strata 48. Dividing 24,587 by 315 = an EF of 78.05.

VCF – A pilot and his observer do not see all the birds as they fly over. They use a visibility correction factor (VCF) determined by the ground crews. The VCF for Strata 48 in 2003 was 2.51.

## SD May Waterfowl Breeding Habitat and Population Survey (example continued)

Example: 2003 Canada goose data

STRATUM	SINGLES	PAIRS	GROUPS	TIB	VCF	EX	BPOP
44	5	14	4	42	2.27	126.38	12.0
48	39	184	24	470	2.51	78.05	92.1
49	18	37	3	113	2.51	92.57	26.3

Total 2003 Spring Population Index = 130,400

#### South Dakota Game, Fish and Parks Harvest Survey

Canada goose harvest is estimated by utilizing five harvest surveys which are sent via email and U.S. mail. Harvest for the August Management Take is estimated by surveying a random sample of residents who purchased a migratory bird certificate prior to August 26. All nonresident Early Fall Canada Goose license holders and resident Special Canada Goose (Bennett County) license holders are sent questionnaires at the close of those seasons at the end of September and mid-December, respectively.

Total Canada goose harvest is estimated using a Migratory Bird Harvest survey and a Nonresident Waterfowl Harvest survey at the seasons end in mid-February (Table 1). Nonresidents are randomly selected from the nonresident waterfowl unit they were licensed in and residents are selected from the list of Migratory Bird Certificate holders. Residents are asked to separate their harvest from the August Management Take (Table 2) to prevent it from being included in the regular season estimate. Residents are also asked to separate their Early Fall Canada goose (September) harvest in order to estimate harvest from that portion of the season (Table 3). Both resident and nonresident recipients are asked to list which county they hunted the most which is used to estimate the distribution of harvest across the state. It is assumed that most harvest occurs in the county hunted most. Historical statistics for all Canada goose harvest can found at: http://www.gfp.sd.gov/hunting/harvest./defalt.apx.

Table 1. All seasons Canada goose harvest survey summary, 2009-2019. (Huxoll 2019)

#### Comparison of the 2010 - 2019 Canada goose harvest statistics

		ident Hunt		•	Nonre	esident Hui	nters			
Year	Number Hunters	Harvest	Ave Day Hunted	Ave Bag	Satis- faction	Number Hunters	Harvest	Ave Day Hunted	Ave Bag	Satis- faction
2010	13,552	123,188	7.53	9.09	5.19	2,198	6,440	4.45	2.93	5.50
2011	13,376	131,505	7.28	9.83	5.31	2,167	6,332	4.25	2.92	5.63
2012	13,725	157,363	7.61	11.47	5.19	2,277	7,054	4.37	3.10	5.44
2013	12,004	117,846	7.54	9.82	5.06	2,160	6,310	4.24	2.92	5.37
2014	12,130	97,956	6.92	8.08	4.96	1,969	5,193	4.31	2.76	5.22
2015	10,228	73,471	7.00	7.18	4.78	2,104	5,482	4.30	2.70	4.98
2016	9,964	85,809	6.98	8.61	4.87	2,046	5,485	4.51	2.77	4.86
2017	9,762	76,827	6.95	7.87	5.06	2,428	6,601	4.19	2.74	5.18
2018	8,633	63,848	6.67	7.40	4.93	2,289	5,638	4.17	2.52	5.11
2019	9,264	78,143	6.85	8.44	5.41	2,209	5,995	4.05	2.82	5.09

Table 2. August Management Take Canada goose harvest survey summary, 2010-2015. (Huxoll 2015)

Year	Hunters	Harvest	Average Days Hunted	Average Season Bag
2010	3,538	29,047	2.99	8.21
2011	3,211	30,300	2.74	9.44
2012	3,581	36,757	3.08	10.26
2013	2,345	18,592	3.42	7.93
2014	2,302	20,671	3.24	8.98
2015	1,686	10,221	3.03	6.06

Table 3. Early fall Canada goose harvest survey summary, 2009-2019. (Huxoll 2019)

### Comparison of the 2010 - 2019 Early Fall Canada goose harvests

	Number		Average Season
Year	Hunters	Harvest	Bag
2010	5,767	44,183	7.66
2011	5,417	50,361	9.30
2012	3,636	28,788	7.92
2013	4,528	29,887	6.60
2014	5,106	28,814	5.64
2015	3,883	20,735	5.34
2016	3,366	27,660	8.22
2017	3,226	25,808	8.00
2018	2,716	17,904	6.59
2019	3,000	21,054	7.02

#### Migratory Bird Parts Collection Survey

Each year the (USFWS) conducts the Migratory Bird Parts Collection Survey, often referred to as the Wing Survey. The survey contains includes waterfowl, dove, and woodcock. Each year, the USFWS asks a sample of hunters from across the U.S. to send in one wing from each duck, dove, and woodcock that they harvested and the wing tips and tail feathers from each goose. Before the start of every hunting season, the USFWS provides each survey participant with postage-paid, wing envelopes for them to send in their parts. These wing envelopes are addressed to one of the four collection points throughout the United States, one in each flyway.

Nationwide, the USFWS receives in excess of 100,000 duck wings and goose tail fans annually. When the parts arrive, they are sorted by species and stored in a freezer until late February, when state and federal biologists from each flyway examine these parts in greater detail at the annual wing-bees. Data from the wing-bees provide estimates of the species, sex, and age composition of the harvest, in addition to supplying information on how harvest has changed through space and time (Tables 4 and 5). These data from the Wing Surveys are important pieces of information used in waterfowl population models and help waterfowl managers set and evaluate management activities. Additional information regarding the federal parts collection survey can be found at <a href="http://central.flyways.us/surveys/large-national-scale-surveys/harvest-survey">http://central.flyways.us/surveys/large-national-scale-surveys/harvest-survey</a>.

Table 4. Central Flyway all season harvest for large Canada geese, 1999-2019 (Dubovsky 2019) ESTIMATED ALL-SEASON HARVESTS OF LARGE CANADA GEESE FOR CENTRAL FLYWAY (Harvest Information Survey)

											CEN
YR	CO	KS	MT	NE	NM	ND	OK	SD	TX	WY	FLYWAY
1999	32,103	52,570	15,109	54,500	968	57,700	22,765		2,896	7,440	375,018
2000	63,823	71,902	31,708	94,961	1,452	69,342	34,508	113,138	9,152	21,401	511,387
2001	29,836	52,248	15,717	65,180	1,194	69,855	8,657	141,110	9,485	11,147	404,430
2002	32,251	56,109	22,386	41,165	673	83,486	11,337	107,376	4,478	11,835	371,097
2003 <sup>1</sup>	53,447	88,653	29,953	82,333	792	92,034	11,248	129,960	19,840	16,906	525,166
2004 1	36,918	64,904	19,807	44,546	1,102	83,877	11,088	83,878	5,703	18,637	370,460
2005 <sup>1</sup>	38,884	75,111	8,351	70,835	1,444	92,345	11,705	68,260	3,118	16,003	386,056
2006 <sup>1</sup>	22,425	41,813	10,611	43,915	369	85,707	15,552	106,366	4,694	13,637	345,090
2007 1	36,858	30,422	6,715	50,091	1,689	83,965	22,507	76,399	3,224	9,500	321,369
2008 <sup>1</sup>	27,993	36,672	4,431	63,477	557	68,047	20,775	74,958	6,092	14,460	317,462
2009 <sup>1</sup>	43,025	73,332	2,839	64,697	1,524	69,234	15,014	78,929	5,458	12,310	366,361
2010 <sup>1</sup>	20,457	47,884	2,073	78,969	1,324	33,523	12,503	68,755	8,347	16,222	290,057
2011 1	13,268	34,784	2,053	55,910	4,652	71,219	11,754	79,798	10,337	11,342	295,117
2012 1	49,744	42,765	1,219	75,699	2,893	104,293	17,320	87,580	10,687	20,942	413,142
2013 <sup>1</sup>	43,446	67,601	1,000	90,463	2,204	139,827	20,918	130,155	2,172	19,288	517,073
2014 1	50,428	85,789	332	88,669	2,183	126,942	12,749	66,287	13,437	14,167	460,983
2015 <sup>1</sup>	27,030	44,215	38,053	76,417	1,015	105,429	22,063	56,074	6,893	13,029	390,218
2016 <sup>1</sup>	39,350	66,113	21,671	94,485	1,369	100,608	19,098	61,413	6,320	19,953	430,380
2017 1	32,623	54,270	30,400	108,619	897	141,502	26,559	70,656	3,550	27,161	496,237
2018 <sup>1</sup>	34,699	34,060	35,225	83,106	5,571	98,009	18,072	59,953	10,893	16,964	396,552
2019 <sup>1</sup>	34,488	32,031	43,954	91,031	1,445	114,382	33,916	46,447	19,206	15,954	432,854

Preliminary

Table 5. Central Flyway Canada goose age ratios, 1999-2019 (Dubovsky 2019)

# CANADA GOOSE AGE RATIOS (IMM/ADULT) IN THE ENTIRE SEASON HARVEST Derived from the Parts Collection Survey

YEAR	CEN FLYWAY	ATL FLYWAY	MISS FLYWAY	PAC FLYWAY	U.S.
1999	0.55	0.60	0.54	0.67	0.59
2000	0.53	0.41	0.50	0.60	0.49
2001	0.58	0.48	0.59	0.56	0.53
2002	0.45	0.40	0.61	0.51	0.50
2003 <sup>1</sup>	0.53	0.56	0.55	0.71	0.56
2004 1	0.40	0.46	0.38	0.61	0.43
2005 <sup>1</sup>	0.54	0.62	0.52	0.47	0.54
2006 <sup>1</sup>	0.47	0.53	0.54	0.45	0.51
2007 <sup>1</sup>	0.40	0.40	0.50	0.44	0.44
2008 <sup>1</sup>	0.51	0.59	0.51	0.38	0.52
2009 <sup>1</sup>	0.57	0.37	0.47	0.50	0.46
2010 <sup>1</sup>	0.60	0.63	0.55	0.45	0.57
2011 <sup>1</sup>	0.64	0.34	0.52	0.50	0.49
2012 1	0.55	0.46	0.40	0.45	0.46
2013 <sup>1</sup>	0.36	0.47	0.39	0.60	0.42
2014 1	0.47	0.36	0.37	0.59	0.42
2015 <sup>1</sup>	0.38	0.41	0.47	0.47	0.43
2016 <sup>1</sup>	0.44	0.44	0.42	0.71	0.46
2017 <sup>1</sup>	0.49	0.50	0.41	0.51	0.46
2018 <sup>1</sup>	0.28	0.24	0.32	0.39	0.30
2019 <sup>1</sup>	0.35	0.41	0.36	0.35	0.37

<sup>1</sup>Preliminary

#### Central Flyway Canada Goose Banding Program

Banding migratory waterfowl is an important citizen science-based management tool, aiding in the determination of vital rates needed for management decisions. This banding program has the following objectives:

10-Nov-20

- 1) Determine timing, distribution, and derivation of harvest
- 2) Calculate survival rates
- 3) Calculate harvest rates
- 4) Develop a Lincoln estimator to calculate indirect population estimates and associated growth rates

Beginning in the summer of 2016 several states (ND, NE, KS, OK) along with SDGFP began operational goose banding in the Central Flyway. As part of the banding assessment it was determined that an annual quota of 1,500 geese, targeting family groups, would be the goal for South Dakota. South Dakota has been a strong contributor to this program, banding over 15,000 Canada geese since 2012 and documented over 2,200 direct recoveries from hunters (Table 6). Harvest rate (recovery rate/reporting rate) analysis indicates harvest rates for banded giant Canada geese in South Dakota ranging from 14%-20% during 2012-2019 hunting seasons (Table 6). This harvest rate is similar to what was observed by Anderson (2005) and highlights how populations have expanded under increasingly liberal regulations while hunter participation has declined (Huxoll 2019). Further analysis of these band recoveries will aid wildlife managers and help to understand the population dynamics of giant Canada geese in the Central Flyway. This long-term commitment will allow wildlife managers to better monitor vital rates of giant Canada geese into the future.

Table 6. South Dakota giant Canada geese banded, recovery rates, and harvest rates, 2012-2019. \*Recovery rate estimate from Zimmerman et al 2009.

Year	# Banded	# Direct Recoveries	Recovery Rate	Harvest Rate (Recovery Rate/.84) *
2012	1,824	307	17%	20%
2013	1,872	313	17%	20%
2014	2,503	404	16%	19%
2015	2,179	259	12%	14%
2016	1,938	311	16%	19%
2017	1,529	203	13%	16%
2018	1,625	252	15%	18%
2019	1,475	178	12%	14%
Combined	14,945 (total)	2,227 (total)	14.75% (mean)	17.5% (mean)

#### CITIZEN INVOLVEMENT AND PUBLIC OUTREACH

Effective decision-making by wildlife agencies necessitates the need to consider public perceptions and opinions, along with potential responses to management policies. In conjunction with hunter harvest and biological data, public involvement is an important component in revising and implementing a Canada goose action plan in South Dakota. Public participation helps ensure decisions are made in consideration of public needs and preferences. It can help resolve conflicts, build trust, and inform the public about Canada goose management in South Dakota. Successful public participation is a continuous process, consisting of a series of activities and actions to inform the public and stakeholders, as well as obtain input regarding decisions which affect them. Public involvement strategies provide more value when they are open, relevant, timely, and appropriate to the intended goal of the process. It is important to provide a balanced approach with representation of all stakeholders. A combination of informal and formal techniques reaches a broader segment of the public; therefore, when possible, combining different techniques is preferred to using a single public involvement approach. No single citizen or group of citizens can represent the views of all citizens. Multiple avenues for public involvement and outreach, therefore, were used in the revision of the Giant Canada Goose Action Plan including open houses, SDGFP Commission meetings, social media, written public comment, stakeholder groups, and other avenues. These approaches are designed to involve the public at various stages of plan development and to ensure opportunities for participation are accessible to all citizens.

#### Canada Goose Stakeholder Group

A stakeholder for this purpose is defined as a person, group, or organization with an interest in the management of Canada geese. Because Canada geese are valued by many South Dakota residents, SDGFP felt it was important to have a diverse representation of stakeholders to provide input for future management of Canada geese in South Dakota. The formation and input from this stakeholder group, however, did not inhibit SDGFP from obtaining and incorporating additional input or opinions on Canada goose management in South Dakota.

The 2020 South Dakota Canada Goose Stakeholder Group included representation from the following: general public, goose hunters, private landowners, agricultural interests, and conservation organizations. Those who served on the South Dakota Canada Goose Stakeholder Group during this planning process can be found on page *ii*. A Canada Goose Stakeholder Group Charter (Appendix B) was shared with all stakeholders that described the purpose, objectives, authority, roles and responsibilities of this group.

The South Dakota Canada Goose Stakeholder Group held two meetings (September 24 and November 12, 2020) via Zoom due to COVID 19 concerns. Information and supportive data were provided by SDGFP staff to ensure all members were knowledgeable about the topics and issues were discussed and deliberated by the group. Key topics and issues discussed by the stakeholder group included the following: status of Canada geese, SDGFP Canada goose depredation program, overview of current management plan, current challenges and

opportunities, statewide population objective, harvest strategies, habitat and access programs, outreach and education, urban goose management, and review of the draft revision of the Canada goose action plan.

Individual views and opinions varied amongst the broad representation of this stakeholder group. While many topics were discussed at length, a great deal of time was devoted to the statewide population objective. It should be noted that there were contrasting opinions at differing levels among those who wanted to maximize hunter opportunities and those who had concerns over crop damage caused by high population levels of Canada geese. As a result, careful considerations of these opinions were included in the identification of the management objectives and strategies necessary to successfully manage Canada geese within the varying social carrying capacities.

#### **Public Meetings**

The term *public meeting* is used as an umbrella term for all types of meetings including but not limited to public hearings, open houses, or workshops. SDGFP uses a variety of public meeting formats designed to be accessible by all members of the public and to provide meaningful opportunities for public involvement. As part of the rule setting process, the SDGFP Commission formally holds a public hearing at each meeting where it takes public testimony regarding pending matters, including but not limited to Canada goose management. In addition to the public hearing process, the Commission also reviews department action plan drafts, related public comments, and formally approves final action plans.

In addition to these formal involvement opportunities, SDGFP provides informal opportunities for public participation. To ensure accessibility to all interested individuals, multiple regional open houses are held each year in different locations and at various times to provide for maximum participation. These open houses are advertised to the public through a variety of outlets and are designed to both inform the public about specific topics (e.g., Canada goose population, season dates, units, etc.) and to gather input and feedback from the public. Canada goose planning meetings and working groups are also used to inform and collect input from targeted stakeholders and groups regarding Canada goose populations and season recommendations. Each given situation is different and each approach to a specific challenge is unique, therefore public involvement strategies use a variety of techniques to encourage all citizens to actively participate.

#### Social Media

The South Dakota Giant Canada Goose Action Plan is located on the South Dakota Game, Fish and Parks website along with other wildlife management/action plans are at <a href="http://gfp.sd.gov/wildlife/management/plans/default.aspx">http://gfp.sd.gov/wildlife/management/plans/default.aspx</a>. Updates on the action plan revision process ere provided at <a href="http://gfp.sd.gov/hunting/waterfowl/goose-management-plan.aspx">http://gfp.sd.gov/hunting/waterfowl/goose-management-plan.aspx</a>. Information on goose hunting season dates and other surveys and reports can be found at <a href="http://gfp.sd.gov/hunting/waterfowl/goose.aspx">http://gfp.sd.gov/hunting/waterfowl/goose.aspx</a>.

Feedback on the action plan was solicited through several different platforms by way of a stakeholder workgroup as well as through public meetings, open house events, news release in the winter of 2021 soliciting comments on the current action plan and future considerations, and the standard SDGFP Commission meeting process. Plan updates and other information were provided through digital platforms by using Facebook, Twitter and targeted email. Scheduled Facebook and Twitter posts were also made after the release date of the plan as reminders to let followers know that this information is available online. However, when users made comments via social networking, they were directed to provide those comments in writing to <a href="mailto:canadagooseplan@state.sd.us">canadagooseplan@state.sd.us</a> or mail them to 523 E. Capitol Ave., Pierre, S.D. 57501 and include a full name and city of residence in order for them to be a part of the official public record.

Media was also informed of the plan through the standard press release distribution process. Press releases were sent via email to a group of over 9,000 recipients (media and customers alike) who have opted in to receive all SDGFP News (or press releases). Press release information was also shared internally with over 550 SDGFP employees and was posted to all SDGFP digital platforms mentioned above as well as online at: http://gfp.sd.gov/news/default.aspx and http://news.sd.gov/.

#### POPULATION MANAGEMENT

When the South Dakota Resident Canada Goose Management Plan was first drafted in 1998, the spring population index objective (three-year average) was 50,000. It was modified in the 2005 management plan to 60,000, and 80,000-90,000 for the 2010 update. The 2016 updated objective management range of 115,000 to 165,000 (Figure 2) was chosen to represent current social tolerance limits, reasonable population management goals, and expectations of sportsmen and women.

Disease and wounding loss can be significant forms of mortality in waterfowl, including Canada geese (Friend 1987). Wetlands with a history of botulism are monitored annually by Department personnel. Large wetland areas prone to botulism outbreaks include Mud Lake in Roberts County, Red Lake in Brule County, and Swan Lake in Walworth County. Other diseases including avian cholera and highly pathogenic avian influenza (HPAI) have the potential to cause mortality in Canada geese. Mortality events will be investigated and if possible, causative agents will be determined through laboratory testing.

Shooting clinics to improve hunter proficiency and understand effective shotgun ranges will be conducted with a goal of at least two per year. Past shooting clinics have been given in Pierre, Chamberlain, Watertown, Marshall County, Webster, Mobridge and Madison along with classroom presentations in Aberdeen, Watertown, Scotland and Pierre. Information on appropriate loads for hunting Canada geese will be provided in SDGFP publications via Tom

Rosters Nontoxic Shot Lethality Table© found at <a href="http://www.gfp.sd.gov/hunting/docs/NontoxicShotLethality">http://www.gfp.sd.gov/hunting/docs/NontoxicShotLethality</a> TRoster.pdf.

#### **POPULATION STATUS**

Since restoration efforts ended in the mid 1990's, spring population estimates have varied from a low of 112,416 from 2004-2006 to a high of 248,135 from 2011-2013. Since Canada geese are highly dependent on wetlands for all phases of their life cycle, populations rise and fall in response to regional wetland conditions. The average annual spring population index of Canada geese in South Dakota for the 5-year period 2010-2014 was 216,536 and the most recent three-year period where we have data (2017-2019) is 166,773 birds, according to data from the USFWS May Breeding Habitat and Population Survey (Zimpfer et al 2015) (Table 7). South Dakota is divided up into three strata and numerous transect lines (Appendix C). A statewide spring population index management range of 115,000-165,000 Canada geese should provide ample hunting opportunities and manageable agricultural conflicts, considering an operational SDGFP wildlife damage management program is in place to cooperatively work with private landowners.

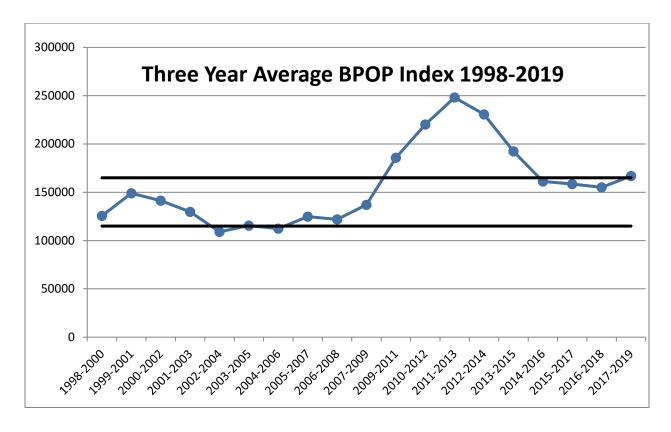


Figure 2. South Dakota Canada goose spring population index (three-year averages), 1998-2019.

Table 7. South Dakota Canada goose spring population index (three-year averages), 1998-2020.

3 Year Period	Strata 44	Strata 48	Strata 49	<u>Total</u>
1998-2000	16,153	79,044	30,416	125,614
1999-2001	19,045	96,269	33,659	148,974
2000-2002	22,180	91,866	27,255	141,300
2001-2003	18,711	85,443	25,543	129,697
2002-2004	14,128	72,539	22,401	109,068
2003-2005	13,262	75,748	26,555	115,565
2004-2006	16,723	70,815	24,878	112,416
2005-2007	19,668	78,626	26,410	124,704
2006-2008	18,959	76,727	26,202	121,888
2007-2009	18,230	82,269	36,549	137,048
2008-2010	18,531	83,173	41,490	143,194
2009-2011	17,377	116,892	51,412	185,681
2010-2012	16,664	140,726	62,953	220,185
2011-2013	14,693	164,062	69,381	248,135
2012-2014	17,951	147,972	64,782	230,706
2013-2015	16,893	124,606	50,878	192,377
2014-2016	20,294	97,256	43,635	161,185
2015-2017	25,946	88,687	43,997	158,630
2016-2018	31,986	81,428	41,616	155,030
2017-2019	31,797	90,591	44,385	166,773
2018-2020	*	*	*	*

<sup>\*2020</sup> May Habitat and Population Survey canceled due to Covid 19.

SDGFP will manage the giant Canada goose population using South Dakota BPOP index (three-year average) objective range of 115,000 to 165,000 geese by the following:

- Annually use the USFWS May Waterfowl Breeding Habitat and Population Survey as the monitoring method to determine spring population index trends (three-year average) of Canada geese in South Dakota. Use strata level estimates to better guide regional management decisions.
- Minimize other causes of mortality, particularly lead poisoning, disease, and wounding loss

#### HARVEST AND SEASON STRUCTURE

The primary mortality factor for Canada goose populations in South Dakota is hunter harvest. Areas included in Unit 1 are primarily managed for locally breeding geese while Units 2 and 3 primarily target staging dark geese later in the season (Appendix D.) When populations exceed objective levels, use of the full federal framework days and daily bag during early fall and regular Canada goose hunting seasons in Unit 1 are warranted (Table 8). The maximum number of days allowed for hunting Canada geese is 107 days. When populations are within the objective range of 115,000-165,000 using the full framework during the regular Canada goose hunting season in Unit 1 and adjusting bag limits/season lengths during the August Management Take and Early Fall season may be warranted. If populations fall below objective levels, season restrictions should be considered (Table 8). Operational goose banding will be maintained and is a cost-effective method to obtain harvest information, movement data, and population vital rates for South Dakota's Canada goose population (Figures 3, 4).

Hunters are the most effective management tool for Canada geese and provide valuable political and financial support as part of the North American Model for Conservation. Recruitment, retention and reactivation of goose hunters is essential to the future of waterfowl conservation, the survival of the hunting heritage that surrounds waterfowl, and a critical aspect of Canada goose management.

SDGFP encourages recruitment of new waterfowl hunters in various ways including loaning hunting equipment, aligning state and federal waterfowl hunting regulations, removing unnecessary barriers to participation such as contradicting legal guidelines or inconsistent age definitions, and providing targeted outreach opportunities to diverse audiences. Examples of SDGFP outreach efforts include hosting youth, women, and beginner supported hunting events, encouraging mentorship for novice waterfowl hunters, teaching comprehensive learn-to-hunt classes such as Hunting 101 and Harvest SD, hosting Becoming an Outdoor Women waterfowl hunting events, and providing waterfowl programs for families and students of all ages at the two Outdoor Campuses. In addition to hunter recruitment, it's important to retain the current individuals already participating and to reactivate lapsed goose hunters.

The creation of goose decoy loaner trailers and development of the Lower Oahe Waterfowl Hunting Access Area pits have provided free and easily accessible ways for both novice and experienced hunters to enjoy waterfowl hunting without the need to own extensive tracts of property or thousands of dollars' worth of their own goose decoys. Supported hunts offered at this location incorporate experienced and lapsed hunters as mentors, ensuring their continued involvement in waterfowl hunting.

As with other migratory bird hunters, Canada goose hunter participation and harvest has declined in recent years. Current resident Canada goose hunter participation (9,264) has declined nearly 30% since 2010 (13,552), as has harvest with 123,188 in 2010 vs 78,143 in 2019. During the Early Fall season from 1999-2003, hunter numbers and harvest averaged 9,457 and 38,412, respectively. From 2010-2019 hunter numbers began to decline with an average harvest of 29,519 (Table 9). This decline has occurred despite increasing the area open to hunting during the early fall season from 27 up to 56 counties as well as liberal bag limits. Hunter numbers and harvest in 2019 were 3,000 and 21,054, respectively, with a daily bag of 15 in 54 counties. Declines in Early Fall Canada goose hunter participation since the early 2000's is a concern with roughly half the number of hunters participating since 2003 (Table 9).

Beginning in 2007, the east tier dark goose framework was extended to 107 days, the maximum allowed under the Migratory Bird Treaty Act. In addition, in 2010 South Dakota began to utilize an August Management Take (AMT) in areas of the state experiencing high levels of agricultural depredation or concerns regarding human safety (Table 10). These days open to hunters are outside the federal framework and are meant to address extreme levels of depredation on agricultural fields by locally breeding giant Canada geese. Despite high interest initially, participation and harvest has declined sharply since a peak of over 36,700 geese estimated to have been taken in 2012 by 3,636 hunters to 10,221 geese harvested by 1,686 hunters in 2015 (Table 10).

Table 8. Canada goose management decision table.

	RESTRICTIVE	MODERATE	LIBERAL
"MANAGEMENT	MANAGEMENT	MANAGEMENT	MANAGEMENT
TOOLS"	Increase Population	Maintain Population	Decrease Population
Justification	Canada goose population below objective based on available biological data, hunter survey comments, landowner comments public comments, and field staff observations.  Goose depredation on row crops is expected to be limited and should be adequately addressed through the wildlife damage management program.  Non-lethal tools will primarily be used; however, unique situations may be addressed using nest work or kill permits.	Canada goose population at objective based on available biological data, hunter survey comments, landowner comments, public comments, and field staff observations.  Manageable Canada goose depredation on row crops is expected but should be adequately addressed through wildlife damage management program.  Non-lethal tools will primarily be used, but chronic depredation issues may be addressed using nest work and kill permits.	Canada goose population above objective based on available biological data, hunter survey comments, landowner comments, public comments, and field staff observations.  Goose depredation on row crops is expected to be above desired levels. The wildlife damage management program has difficulty addressing requests in a timely manner. Non-lethal tools will be used, but nest work and kill permits may be used more frequently to stop row crop damage.  Indicators for this category would be moderate to overabundant populations causing moderate to major depredation issues.
Spring Population Index (3-Year Average)	Below 115,000	115,000-165,000	Above 165,000
Regular Season Days	Full Framework	Full Framework	Full Framework
Regular Season Daily Bag	Daily Bag: Unit 1: 3 - 5 Units 2 and 3: 4	Daily Bag: Unit 1: 5 - 8 Units 2 and 3: 4	Daily Bag: Unit 1: Up to 8 Units 2 and 3: 4
Early Fall Season (Unit 1)	Yes (Consider Restricting Season Length) Daily Bag: 3 - 5	Yes Daily Bag: 5 - 8	Yes Daily Bag: Up to 15
August Management Take  Not available except for human safety concerns.		Can be available in areas with unacceptable levels of crop depredation or human safety concerns.  Daily Bag: 8	Can be available in areas with unacceptable levels of crop depredation or human safety concerns.  Daily Bag: Up to 15

Table 9. Early fall Canada goose hunting seasons, 1996-2019.

Year	# Hunters	Daily Limit	# Counties Open	Harvest
1996	6,586	1 & 2	10	12,866
1997	6,506	2	13	11,281
1998	6,682	4	13	15,768
1999	9,173	5	14	25,960
2000	10,142	5	20	37,365
2001	8,358	5	27	51,491
2002	9,459	5	27	34,831
2003	10,152	5	27	42,417
2004	7,662	5	27	26,113
2005	5,686	5	28	21,499
2006	6,095	5	28	25,755
2007	5,876	5	56	26,698
2008	5,275	5	55	27,924
2009	6,157	5	55	39,275
2010	5,767	8	55	44,183
2011	5,417	8	55	50,361
2012	3,636	15	55	28,788
2013	4,528	15	54	29,887
2014	5,106	15	54	28,814
2015	3,883	15	54	20,735
2016	3,366	15	54	27,660
2017	3,226	15	54	25,808
2018	2,716	8	54	17,904
2019	3,000	8	54	21,054

Table 10. August Management Take summary, 2010-2015.

Year	# Hunters	Daily Limit	# Counties Open	Harvest
2010	3,538	8	15	29,047
2011	3,211	8	17	30,300
2012	3,636	15	22	36,757
2013	2,345	15	23	18,592
2014	2,302	15	23	20,671
2015	1,686	15	23	10,221

#### **HUNTING OPPORTUNITY**

SDGFP will provide maximum hunting opportunity consistent with the population objective while maintaining a quality hunting experience by the following:

- Use the full federal framework during the Early Fall and regular Canada goose hunting seasons with maximum bag limit and number of days allowed when the spring population index exceeds the population objective of 165,000 birds. Consider an August Management Take in areas experiencing unacceptable levels of damage to agricultural crops (Table 8).
- Use the full federal framework during the regular Canada goose hunting season and make appropriate adjustments to bag limit and/or season length during the Early Fall season when the three-year average spring population index is within the population index range of 115,000-165,000 birds (three-year average). Consider an August Management Take in areas experiencing unacceptable levels of damage to agricultural crops or human safety concerns (Table 8).
- Reduce bag limits and/or season length during the Early Fall and regular Canada goose hunting seasons when the spring population index falls below the population objective of 115,000 birds. Do not utilize AMT unless human safety concerns are being addressed (Table 8).
- Annually use a SDGFP post-season hunter survey to collect and monitor harvest data and hunter satisfaction for August Management Take, Early Fall Canada goose, and regular goose hunting seasons.
- Annually use USFWS parts collection surveys to collect and monitor harvest estimates and goose age ratio data for Canada goose hunting seasons.
- Maintain an operational Canada goose banding program and conduct a standardized band analysis program in South Dakota.
- Continue to support efforts to increase recruitment, retention and reactivation of goose hunters in South Dakota.

#### DAMAGE MANAGEMENT

From the year 2000 through 2019, SDGFP has spent over \$6.2 million addressing Canada goose depredation on private lands (Figure 5). Annual expenditures range from approximately \$145,000 to \$717,000 and impact hundreds of landowners. Because these programs are funded one-hundred percent by sportsmen and women, SDGFP requires that all landowners that participate in Canada goose depredation abatement programs sign an agreement that states, "the Producer agrees to allow reasonable, free public hunting access to non-family members who obtain proper permission" and "the Producer agrees NOT to charge any person or entity a fee or payment for Canada goose hunting access". To achieve successful Canada goose management, it is imperative that sportsmen and women have access to private lands and Canada goose populations are largely managed through regulated hunting. Additionally,

hunting has been shown to increase social/landowner tolerance of wildlife damage in some situations (Conover 2001).

The demand for Canada goose damage abatement services fluctuates annually due to population levels, reproductive success, time of year, wetland conditions, and changes to agricultural practices. However, the most significant factors that affect social tolerance and demand for Canada goose damage abatement services are local Canada goose population levels and landowners' financial dependency on affected crops. For example, Lacey et al. (1993) found that tolerance for wildlife depredation quickly diminished as landowners' economic dependency on their land increased. When the spring Canada goose population index peaked in South Dakota in 2012, SDGFP experienced record numbers of requests for assistance from landowners as well as record amounts of expenditures to reduce Canada goose damage on private property (Figure 6). In a survey conducted by Longmire (2014) 42% of responding landowners that had Canada geese present on their property indicated that Canada geese had caused damage to their property within the last year. Similarly, Gigliotti (2007) found that 37% of landowners that responded to the survey indicated they had Canada goose damage within the past two years.

In eastern South Dakota, conflicts with Canada geese occur during the summer months (mid-May through early-August) when adult birds are molting feathers and are flightless and when goslings are being raised and haven't fledged. When these conditions occur adjacent to agricultural areas, Canada geese can cause damage to growing crops (Schaible et al. 2005). Spring and fall migrations primarily occur before and after crop development and harvest, limiting the potential for agricultural depredation. Due to the wetland-agriculture matrix that occurs in eastern South Dakota, there are many areas where depredation occurs. Flightless geese gain access into agricultural fields from adjacent water bodies and begin feeding on growing crops. While a variety of growing crops (wheat, oats, corn, soybeans, etc.) can be damaged, the majority of the damage occurs in soybean fields. Radtke and Dieter (2011) also found that this flightless period is the most problematic because it overlaps with the early stages of crop development, specifically for soybeans. Corn and wheat typically grow fast enough that the plants can outgrow the feeding activity from the Canada geese. While these crops can be damaged in the very early stages of development, they can recover quickly and are not as sought after by Canada geese later in development. Soybeans are planted later in the growing season, with early stages of growth coinciding with the Canada goose flightless period. Dieter, et al. (2013) utilized time-lapse photography and documented substantial damage to soybean plants from 20-30 Canada geese in a single day. Radtke (2008) found that soybean fields near water bodies or wetlands that were not protected by SDGFP's damage abatement programs experienced approximately three acres of damage. Schaible et al. (2005) documented damaged area as high as 11.6 acres in some extreme cases. In both situations damage estimates were based from visual observations. The damage to soybeans can be severe and dependent upon the growth stages of the plants. The soybean plants can recover but yields can be impacted. Other times, growing points of the soybean plant are damaged, preventing re-growth. Damage to crops caused by Canada geese can be substantial to some producers (Appendix E).

#### SDGFP Goose Depredation Management Program

SDGFP's Canada goose depredation abatement program and services are multi-faceted and designed to prevent and/or reduce crop damage caused by Canada geese. SDGFP's non-lethal abatement techniques include permanent fence, temporary electric fence, temporary and permanent vegetative barriers (i.e. wheat or grass buffer strips), food plots, and various hazing techniques (i.e. propane cannons, cracker-shells, kites and flagging, coyote decoys, and harassment). SDGFP also utilizes their Special state Canada goose permit obtained from the USFWS which allows SDGFP and its sub-permittees to conduct resident Canada goose management and control activities through egg and nest destruction, trapping, relocating, and lethal take of Canada geese in order to contribute to human health and safety, protect personal or public property, and prevent injury to people and property in accordance with all conditions specified in 50 CFR 21.26. This permit allows SDGFP the annual take of up to 9,000 Canada geese and 2,500 nests (Appendix F). Use of this permit varies due to the number of local birds, overall population levels, effectiveness of non-lethal techniques, severity of crop damage, and the history of crop damage at certain locations (Figure 7). SDGFP has increased the use of landowner kill permits in recent years. The ability to issue landowner kill permits has better engaged producers and increased social tolerance for Canada geese in many situations. The human disturbance caused by removing a small number of birds at a specific location often haze geese away from the immediate area. Kill permits have no negative affects to the overall population as a small number of birds are removed relative to the total population (i.e. less than 1% of the population). In 2019, 396 kill permits were issued with 772 birds taken or an average take per permit of approximately two birds.

SDGFP has implemented egg addling techniques in certain areas of South Dakota that have a history of crop damage. The USFWS permit allows the use of three techniques: puncturing, shaking, or oiling. Once SDGFP determines that egg addling is an appropriate management approach at a specific location, SDGFP staff locates nests (typically on islands) and apply oil (mineral oil) or drill holes in the eggs, killing the developing embryo. Both of these egg addling techniques are effective at reducing hatching success (Christen, et al.1995 and Cooper and Keefe 1997). Eggs are addled once most females have completed clutches and are incubating eggs. Addled eggs are left in the nest while the female continues to incubate the eggs even though they will not hatch. By the time the female goose realizes that the eggs are not going to hatch it is too late to re-nest. Christen, et al. (1995) found that Canada geese whose eggs where addled did not re-nest in the immediate area. SDGFP also has experienced essentially no renesting at addling sites as repeated visits to the nesting islands typically results in no new nests being found.

The use of trap and relocation of Canada geese to address crop damage or urban conflicts has not been utilized in South Dakota since 2012. Canada geese have expanded their range to nearly all areas of South Dakota and this technique requires substantial staff resources to capture and relocate the birds. Also, unless the birds are young and have not gained flight, they may return to the location where they were captured. SDGFP utilized trap and relocation of a limited number of urban and nuisance birds (1,442) during the years from 2000 to 2011

(Appendix G, H). Due to Canada geese expanding their current occupied range in South Dakota and the potential conflicts when croplands are present, SDGFP discontinued relocating Canada geese in nearly all circumstances. If unique situations arise where relocation of geese is used, only goslings will be moved.

The most successful and widely used abatement technique used to address crop damage from Canada geese is the installation of temporary electric fence (Appendix I). The fence is installed along the edge of the water body and is approximately 12 inches above the ground and utilizes energized solar units and plastic posts. This fence serves as an effective barrier to flightless Canada geese and unless many birds put pressure on the fence to gain access to growing crops, can be very effective. (Radtke and Dieter 2011) found that utilizing electric fence to protect growing crops is effective at limiting crop damage at certain locations in eastern South Dakota. For many years, SDGFP has successfully implemented this management technique across eastern South Dakota to reduce Canada goose damage to growing crops.

SDGFP also provides cooperative funding to landowners that plant wheat, other taller crops (i.e. millet) or plant native grasses as buffer-strips around wetland edges (Appendix J). These buffers strips can provide a feeding area and/or a protective band of taller vegetation which serves as a visual barrier around the wetland limiting Canada geese access to cropped fields. Radtke and Dieter (2010) documented that Canada geese would only travel inland to feed on soybeans a maximum of 36 meters during their research. However, Werner et. al (2019) found that Canada geese would travel into soybean fields up to 73 meters. In fiscal year 2015, SDGFP spent over \$50,000 in cost-share assistance to cooperating landowners that planted food plots and buffer-strips of wheat, primarily in northeastern South Dakota. Landowners that plant wheat buffer-strips as a protective barrier around other crop types such as soybeans are eligible for up to \$4,000 of cost-share assistance to establish the buffer-strip. This assistance includes a \$40 per acre payment in addition to the average rental rate. Native grass buffer-strips provide a barrier of tall grasses to protect crops while also providing wildlife habitat. Landowners that plant these buffer-strips may also receive annual payments for signing a Conservation Reserve Program (CRP) contract. Due to fluctuating water-levels, certain restrictions from USDA, and different management practices needed to establish and manage these native grass bufferstrips, the interest from landowners for this component of the program has been minimal.

Where appropriate, geese can be lured to use public lands by providing mowed loafing sites baited with grain. These goose feeding sites serve as a valuable nonlethal wildlife damage abatement technique. If maintained, these feeding sites can reduce local damage of agricultural crops by providing birds an undisturbed molting site. Geese often graze these sites continually creating a "grazing lawn" that provides a high protein food source to molting geese and growing goslings.

Finally, SDGFP employs several hazing techniques (i.e. propane cannons, pyrotechnics, dogs, flags, kites, coyote decoys and harassment with boats or ATV's) to scare and haze the birds away from the immediate areas (Appendix K). Hazing can be an effective management tool but takes repeated and consistent efforts to be effective. Many times, Canada geese can become

habituated to these hazing efforts and they are effective for only short amounts of time (Heinrich and Craven 1990).

SDGFP utilizes hunting as the primary management tool to address Canada goose populations whenever possible. The Early Fall season and AMT were developed to reduce local populations in areas experiencing high levels of depredation using hunters. Unfortunately, most depredation situations occur outside the frameworks of available hunting seasons. In an effort to haze local birds away from traditional locations that experienced crop damage, SDGFP implemented the Spring Canada Goose Program in 2013 and 2014. This experimental program utilized volunteers to take Canada geese from identified areas under SDGFP's special state Canada goose permit authorized by the USFWS. The Spring Canada Goose Program was an attempt to utilize human disturbance to move birds away from traditional damage areas as well as reduce the overall number of birds in localized areas during the month of April. In 2013 and 2014, volunteers took 820 birds and 665 birds, respectively. Based upon weights from birds that were killed, SDGFP reported that approximately 95% of the birds killed were giant Canada geese, not smaller arctic nesting Canada geese. The number of birds taken was substantially lower than SDGFP anticipated. Reported comments from volunteers indicated that killing Canada geese was very difficult because the use of more traditional hunting tools and techniques (i.e. calls, blinds, decoys, etc.) could not be utilized under the special state Canada goose permit authorization. Other reported comments were related to time conflicts with other activities such as spring fishing and turkey hunting. Due to the minimal number of birds killed, difficulty of killing the birds, and negative comments received from non-participating hunters that did not support the program, SDGFP determined to no longer utilize this management tool.

SDGFP continues to research and evaluate new and innovative ideas and solutions to address Canada goose conflicts with agricultural crops. Most recently, SDGFP has worked cooperatively with a private chemical company, South Dakota State University, and the USDA National Wildlife Research Center on the development of a chemical deterrent and the associated best management practices that when applied to soybean plants, would protect the plants from Canada goose damage. Chemical deterrents have the potential to be effective at reducing crop damage (Werner et al. 2009) as well as potentially being more economical and less labor intensive than current abatement techniques (Dieter, et al. 2014). This ongoing research will take time to develop and meet all the regulatory requirements but has potential as another non-lethal management tool to reduce Canada goose damage to soybean fields in the future (Werner et al. 2019).

While many of these management techniques and strategies have proven successful over the past 20 years, Canada goose depredation and the associated conflicts will continue to challenge SDGFP. These matters not only involve the management of Canada geese but also include socio-economic and political dynamics that must be considered as well. To help reduce or alleviate many of these conflicts, SDGFP must ensure that Canada goose populations are managed effectively and that all management objectives are being met. Defined wildlife population levels and management objectives are critical to effectively manage wildlife

populations. SDGFP acknowledges that wildlife damage programs will not be able to completely resolve all issues regarding Canada goose depredation. However, SDGFP has a proven history of working with private landowners and is committed to cooperatively working with private landowners into the future to implement reasonable solutions to address most concerns.

There are several municipalities in South Dakota that deal with urban geese and associated conflicts. In most situations, SDGFP only provides technical assistance to municipalities as SDGFP's wildlife damage management program does not operate within city limits. In urban and suburban areas where hunting is not a management option due to firearm restrictions and human safety concerns, municipalities can implement population reduction techniques such as egg/nest destruction and other culling techniques (per USFWS regulations) along with hazing, fencing, the development of alternative feeding/loafing sites. SDGFP has been working with municipalities on cooperative goose management plans to address urban goose conflicts. In late 2008, SDGFP staff worked with Rapid City to help alleviate urban goose and domestic waterfowl complaints. Part of this process was the development of a city waterfowl management plan in 2009. In 2011, the city of Sioux Falls also adopted an urban wildlife management plan that includes Canada goose management. These plans follow several basic concepts used in urban deer management plans: enactment of wildlife feeding bans, short- and long-term management options, long-term evaluations of the plan's effectiveness and results of the management options, and partnership with SDGFP staff. (Appendix L).

Recreational lakes with high human usage within the Black Hills National Forest and Custer State Park pose a unique challenge for managing Canada geese that are utilizing these lakes. These lakes were developed within and among coniferous forest habitats with steep banks and rocky shorelines. Many of these lakes are surrounded by campgrounds and recreational use sites. The few areas on these lakes that are suitable for geese to come to shore to feed and loaf are the areas where swim beaches, picnic areas, and boat ramps are located. There are concerns for public health safety due to the goose fecal droppings along the beach and other shoreline locations where the public frequent.

Recently, the number of Canada geese nesting and molting on these developed lakes has increased and Canada geese have learned to use these same developed shorelines for feeding and loafing, particularly during June, July, and August which also coincides with peak recreational use of these lakes. SDGFP and some U.S. Forest Service (USFS) concessionaires have implemented several non-lethal techniques such as hazing and other deterrents but have been unsuccessful at hazing the birds away from the immediate area.

While hunting is the most effective management tool for controlling Canada goose numbers in most situations, hunting is prohibited due to safety concerns and the high human-usage of campgrounds, trails, public beaches, and boat ramps associated with these recreational lakes managed by the USFS and Custer State Park. Additionally, because the lakes are situated within a forest, hunting opportunities on adjacent lands are virtually nonexistent and some molting geese which originate from outlying areas may leave prior to established hunting seasons.

Some key management steps that will be considered for these and other unique management situations are the following:

- Placement of "No Feeding Ducks and Geese" signs on recreational sites.
- Issue a special permit as a sub permittee and attempt to locate goose nests around the lake for egg addling during mid-April to May 1<sup>st</sup>.
- Where feasible, attempt to discourage molting geese from staying on the lake by
  continuing to employ a number of different hazing techniques including use of a special
  kill permit to shoot or use hazing devices with the use of a boat when geese start
  arriving until the flightless period begins which normally occurs from late May through
  June. Hazing techniques may not be feasible to implement in some areas due to human
  safety concerns.
- From late June through the first week of July, capture geese for lethal removal. While SDGFP may attempt to significantly reduce a population of geese on a particular lake, it is not possible to completely remove geese from an area nor is this a strategy that SDGFP will employ. This removal technique will be evaluated on an annual basis because of the potential for annual molt movements and behavior of geese from other locations.

These non-lethal and lethal removal strategies should reduce the overall number of Canada geese in the immediate areas of the targeted lakes which should increase the social tolerance of the remaining geese and reduce the severity of the human-wildlife conflicts. SDGFP understands that other management challenges like these within the Black Hills could occur anywhere in South Dakota and that each situation is unique and adaptive management will be considered.

SDGFP will cooperatively work with private landowners and municipalities to reduce Canada goose depredation to growing crops, human safety concerns, and other human-wildlife conflicts by the following:

- Respond to all Canada goose depredation concerns on private land and human-wildlife conflicts in a timely manner.
- Annually evaluate effectiveness of WDM depredation abatement techniques, services, and programs such as:
  - Non-lethal abatement techniques include permanent fence, temporary electric fence, feeding sites, temporary and permanent vegetative barriers (i.e. wheat or CRP buffer strips), and various hazing techniques (i.e. propane cannons, crackershells, kites and flagging, coyote decoys, and harassment)
  - Lethal techniques include egg and nest destruction, trapping, relocating, and lethal take as authorized by USFWS permit.
  - Discuss other alternative wildlife damage management tools.
- Continue to develop and research new techniques that can minimize crop damage and damage to private property caused by Canada geese.

- Continue to obtain and utilize the USFWS special state Canada goose permit to address Canada goose depredation concerns in areas where determined appropriate.
- Continue to evaluate funding levels to ensure sufficient funds are available to address Canada goose depredation requests for assistance from private landowners.
- Continue to utilize hunting opportunities where/when possible to address Canada goose depredation on private land and human-wildlife conflicts in other areas.
- Continue to cooperatively work with municipalities and other entities to address human safety concerns and human-wildlife conflicts, regarding Canada geese.

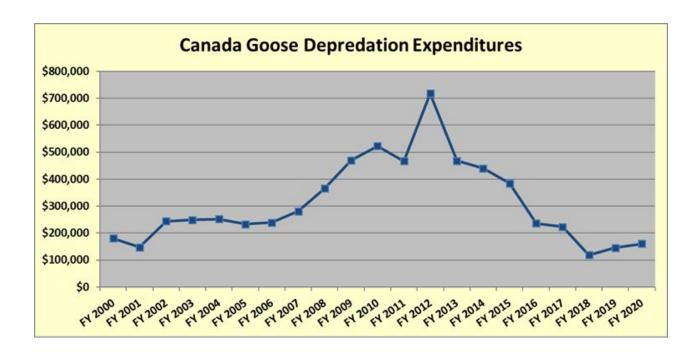


Figure 3. Annual Canada goose depredation expenditures for fiscal years, 2000-2020.

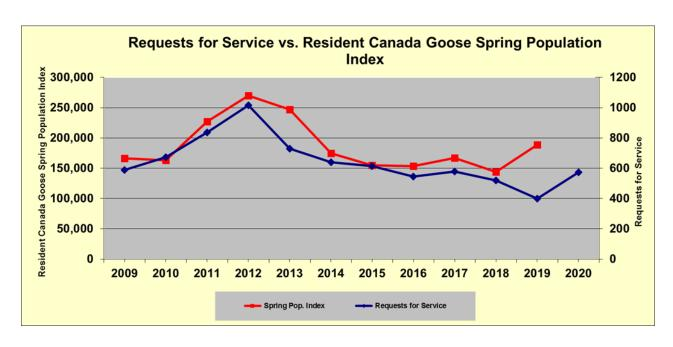


Figure 4. Requests for depredation service versus Canada goose yearly spring population index, 2006-2020.

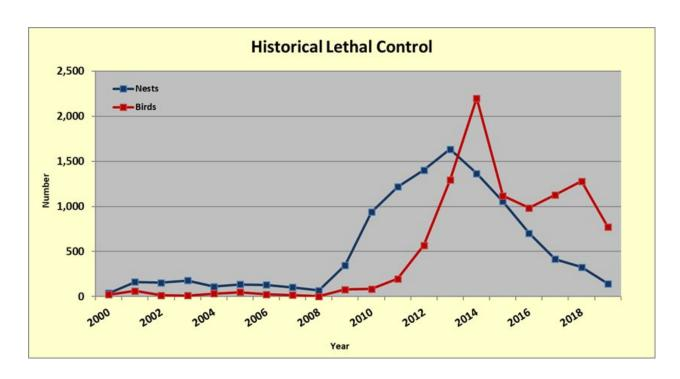


Figure 5. Special state Canada goose permit activities, 2000-2020

### **HUNTING ACCESS**

Providing quality hunting access to both public and private land is important for hunter recruitment, retention and reactivation. As previously discussed, hunters are critical for managing Canada goose populations. Maintaining and increasing goose hunter numbers in South Dakota also serves to strengthen support for wetland and grassland conservation in South Dakota. Additionally, the North American model for wildlife management primarily uses sportsmen's dollars for the continued management and sustainable use of Canada geese in South Dakota.

All public wildlife lands including Game Production Areas, Waterfowl Production Areas, and National Wildlife Refuges are open to the public hunting during open seasons and for viewing and photographic opportunities year-round. SDGFP owns approximately 717 Game Production Areas (GPA's) in fee title with over 295,000 acres. The USFWS owns 1,000 Waterfowl Production areas in South Dakota totaling nearly 150,000 acres. SDGFP has an active land acquisition program and should continue to purchase high quality Canada goose habitat in the form of GPA's from willing sellers into the future.

Beginning in 2009, SDGFP began a groundbreaking habitat and access program in partnership with USDA, the James River Watershed Conservation Reserve Enhancement Program (CREP). As of the fall of 2018, over 81,000 acres were enrolled into this highly successful habitat and access program. Both wetlands and uplands are restored through CREP, providing nesting and brood rearing habitat for Canada geese. The South Dakota James River CREP has provided a strong boost for wildlife in eastern South Dakota, while providing hunters with quality hunting access to private lands. South Dakota GFP also leases roughly 1.2 million acres as part of its Walk-In Area (WIA) program, many in prime Canada goose hunting areas.

A portion of the WIA enrolled lands includes 46,000 acres enrolled as Cooperative Hunting Access where driving is permitted to place and retrieve waterfowl decoys. SDGFP also currently leases over 31,000 acres of private land in Hughes and Sully Counties as part of the Lower Oahe Waterfowl Access Program. This unique mixture of decoy and pass shooting opportunities provides public access to late season Canada goose hunting on private land adjacent to Lake Oahe. In addition, decoys, blinds, and trailers are available on loan to hunters in need of equipment. Information on the most recent updated boundaries and rules for public and private lands open to hunting in South Dakota can be found at <a href="https://www.gfp.sd.gov/hunting/areas/maps/updates.aspx">www.gfp.sd.gov/hunting/areas/maps/updates.aspx</a>. In addition, maps can be downloaded into GPS units and smartphones at <a href="https://www.gfp.sd.gov/hunting/areas.">www.gfp.sd.gov/hunting/areas.</a>. Since 2011, SDGFP also acquired 14 properties as GPA's for \$2.5 million dollars, leading to the protection of 830 acres of upland and 424 acres of wetland habitat.

SDGFP will provide the public with quality Canada goose hunting access opportunities on private and public lands by the following:

• Continue to promote, utilize, and target SDGFP's Walk-In Area and Controlled Hunting Access Programs specifically for Canada goose hunting opportunities.

- Continue to provide up-to-date private land hunting access and public hunting land layers for free download to GPS units and smartphones.
- Continue to acquire Game Production Areas offering Canada goose hunting opportunities from willing sellers.
- Continue to utilize social media and other effective communications methods to promote and encourage hunters to ask permission to hunt private lands.

#### **HABITAT**

The Prairie Pothole Joint Venture (PPJV) is a voluntary, self-directed partnership that functions as a network of partners at the local, regional, national and international levels. The joint venture system across North America serves to step down habitat goals and objectives outlined in the North American Waterfowl Management Plan (NAWMP). The partnership involves federal and state agencies, non-governmental conservation groups, private landowners, scientists, universities, policy makers, resource managers, corporations interested in conservation, and others interested in prairie habitat conservation. SDGFP participates directly in the PPJV via its seats on the management board and technical committee.

SDGFP has had a long and highly successful history working with private landowners to develop wetland and grassland habitat within the PPJV. SDGFP private lands staff works cooperatively with farmers and ranchers to improve management of wetland and grassland habitats through the department's Wetland and Grassland Habitat Program. Private lands biologists located across the state work with landowners – primarily producers engaged in grass-based livestock operations – to plan and implement a variety of on-the-ground conservation practices. Technical and financial assistance is provided for a variety of wetland and grassland habitat restoration techniques including wetland restoration, wetland enhancement, upland restoration, and upland enhancement. Go to <a href="https://www.habitat.sd.gov">www.habitat.sd.gov</a> to learn more about the landowner programs and assistance available.

From 2009-2019 SDGFP private lands biologists completed 355 projects with private landowner cooperators to enhance or restore 55,879 acres of upland habitat and 213 acres of wetland habitat within the Prairie Pothole Joint Venture portion of South Dakota. Total cost of all projects was \$3,077,334 with cost-share of \$1,532,513 provided to landowners by SDGFP. Landowner partners contributed \$1,272,875 and other conservation partners provided \$271,946 toward the projects. Canada geese are highly dependent on seasonal and semi-permanent wetlands for many aspects of their life cycle including nesting, brood rearing, and molting (Naugle 1997). Restoring, maintaining, creating, and enhancing wetlands are vital in providing the necessary habitat to meet the needs of Canada goose populations. SDFGP should encourage policies and programs that facilitate wetland conservation and maintain an active private lands habitat program. Nesting sites can be a limiting factor for Canada geese, especially during periods of drought (Naugle 1997).

Another extremely important source of funding for prairie conservation work in South Dakota is the North American Wetland Conservation Act (NAWCA) grant program. This federal program is administered by the USFWS and is intended to fund migratory bird conservation projects delivered by joint venture partnerships throughout North America. Generating required nonfederal matching funds has always been a challenge in South Dakota and SDGFP has long played a vital role in providing needed matching funds to project partners. Since 2005, SDGFP has provided nearly \$8.8 million in matching funds to NAWCA funded projects that have focused on delivering wetland and grassland conservation and enhancement projects on private and public lands. Much of that match (\$6.9 million) was committed to 14 separate partner grants/projects that focused on acquiring conservation easements from willing sellers to protect wetland and grassland habitats in priority landscapes within the PPJV portion of the state.

SDGFP will use federal, state, and local partnerships and programs to address Canada goose habitat issues, challenges, and opportunities by the following:

- Continue active involvement in the Prairie Pothole Joint Venture through participation on both the management board and technical committee.
- Continue to engage in state level and local partnerships to guide development and delivery of state and federal habitat programs benefitting Canada geese.
- Continue to support an active private lands habitat program and provide cost share and technical assistance to landowners for wetland and grassland habitat conservation.
- Continue to restore, create, enhance, and protect wetlands and grassland buffers throughout South Dakota to provide habitat for giant Canada geese.

#### **COOPERATIVE MANAGEMENT**

Scientific research is an important way for SDGFP to learn about and assist in management decisions regarding wildlife populations, including Canada geese. As information needs arise, proposals are generated, evaluated, and prioritized during the SDGFP's annual research review process. Since 1948 waterfowl have been managed cooperatively along administrative flyway boundaries based on migratory pathways: the Atlantic, Mississippi, Central, and Pacific (Appendix M). SDGFP is an active partner in the Central Flyway Council and Central Flyway Technical Committee. The Flyway Councils and Technical Committees are involved in many aspects of migratory game bird management, including development of recommendations for hunting regulations and assisting in research and habitat management activities. South Dakota currently serves as chair of the Western Prairie/Great Plains east tier Canada goose committee within the Central Flyway Technical Section. This committee deals with management issues concerning temperate nesting giant Canada geese in North Dakota, South Dakota, Nebraska, Kansas, and Oklahoma. The Flyway process is the primary venue for SDGFP to engage with the USFWS on migratory bird management issues. More information on the Flyway system can be found at www.flyways.us.

SDGFP will evaluate and prioritize Canada goose research and management needs by the following:

- Periodically collaborate with stakeholders to collect and assess research and management needs and ideas.
- Formally evaluate the Giant Canada Goose Action Plan at least every five years.
   Updates and changes to the plan, however, may occur more frequently as needed.
- Send at least one staff member to Central Flyway Council and Technical Committee meetings. These meeting facilitate the exchange of information between member states and USFWS on survey techniques, harvest regulations, research and habitat management.
- Continue to send at least two representatives to the Central Flyway Wing-bee to assist in aging and classifying Canada geese sent in through the USFWS parts collection survey.

#### **PUBLIC OUTREACH**

Informing the public on giant Canada goose management activities is critical for an understanding of why certain management tools are being implemented. A multitude of outreach efforts will be used to ensure this information is being made available to the greatest extent possible for those interested in the management of Canada geese.

SDGFP will Inform the public on giant Canada goose ecology, management and research by the following:

- Provide an electronic copy of the "Management of Giant Canada Geese in South Dakota" and "South Dakota Giant Canada Goose Action Plan, 2021-2025" on the department's website. Printed copies will be available upon request.
- In 2023, host an interim meeting of the Canada goose management stakeholders' group to review and discuss progress towards implementing the action plan.
- Provide research completion reports on the SDGFP website at http://gof.sd.gov/wildlife/management/research-projects.
- Continue to provide hunter harvest and public opinion survey reports on the SDGFP website.

#### LITERATURE CITED

- Anderson, B.J. 2005. Movements, Productivity, and Band Recovery Analysis of Giant Canada Geese in Eastern South Dakota. PhD Dissertation. South Dakota State University, Brookings, SD.
- Bookhout, T.A. 1996. Research and management techniques for wildlife and habitats, The Wildlife Society, Lawrence, Kansas, USA.
- Christens, E., H. Blokpoel, G. Rason, and S.W.D. Jarvie. 1995. Spraying white mineral oil on Canada goose eggs to prevent hatching. Wildlife Society Bulletin 23:228-230.
- Coluccy, J.M., R.D. Drobney, D.A. Graber, S.L. Sheriff, and D.J. Witter. 2001. Attitudes of central Missouri residents toward local giant Canada geese and management alternatives. Wildlife Society Bulletin 29:116-123.
- Conover, M.R. 2001. Effect of hunting and trapping on wildlife damage. Wildlife Society Bulletin 29:521-532.
- Cooper, J.A. and T. Keefe. 1997. Urban Canada goose management policies and procedures.

  Transactions of the North American Wildlife and Natural Resources Conference 62:412-430.
- Dieter, C.D. and B.J, Anderson. 2009a Molt Migration by Giant Canada Geese in Eastern South Dakota. Human-Wildlife Interactions. 3(2) 260-270.
- Dieter, C.D. and B.J. Anderson B.J. 2009b. Reproductive success and Brood Movements of Giant Canada geese in Eastern South Dakota. American Midland Naturalist 162:373–381.
- Dieter, C.D., B.J. Anderson, J.S. Gleason, P.W. Mammenga, and S.J. Vaa. 2010a. Late Summer Movements by Giant Canada Geese in Relation to a September Hunting Season. Human-Wildlife Interactions. 4(2) 323-246.
- Dieter, C.D. B.J. Anderson, J.S. Gleason, P.W. Mammenga, and S.J. Vaa. 2010b. Survival Characteristics of Giant Canada Geese in Eastern South Dakota, 2000-2004. Human-Wildlife Interactions. 4(2) Pp. 213-231.
- Dieter, C.D., C.S. Warner, and R. Curiong. 2014. Evaluation of Foliar Sprays to Reduce Crop a Damage by Canada Geese. Human-Wildlife Interactions. 8(1): 139-149.
- Dooley, J.L., Szymanski, M.L, Murano, J.M., Vrtiska, M.P. Bidrowski, T.F., Richardson, J.L., White, G.C. 2019. Age Class Dynamics of Canada Geese in the Central Flyway. The Journal of Wildlife Management. Research Article: 9999() 1-19.

- Fisk, K.J. 2014. Waterfowl damage management. Pages 259-266 *in* K.C. Jensen, K.F. Higgins and S.J. Vaa, editors. A history of waterfowl management, research, and hunting in South Dakota. South Dakota Department of Game, Fish and Parks, Pierre, South Dakota, USA.
- Flann, C.J. 1999. Flightless Canada Goose Depredation Abatement and Digestibility of Selected Crops in South Dakota. M.S. Thesis. South Dakota State University. Brookings, SD.
- Friend, M. 1987. Field Guide to Wildlife Diseases. U.S. Fish and Wildlife Service, Publication 167.
- Gigliotti, L.M. 2007. Wildlife damage management program. 2006 Landowner survey / evaluation report. HD-5-07. AMS South Dakota Game, Fish and Parks, Pierre, South Dakota, USA.
- Gigliotti, L.M. 2009. Hunter evaluation of the 2009 Walk-in areas. HD-7-10. AMS South Dakota Game, Fish and Parks, Pierre, South Dakota, USA.
- Gigliotti, L.M. 2010. Canada goose management: population and depredation. Summary of public meetings. HD-1-10. AMS South Dakota Game, Fish and Parks, Pierre, South Dakota, USA.
- Gleason, J.F., J.A. Jenks, D.E. Naugle, P.W. Mammenga, S.J. Vaa, and J.M Pritchett. 2015. Harvest Demographics of Temperate-Breeding Canada Geese in South Dakota. Human-Wildlife Interactions. 9(1) 14-35.
- Gleason, J.F. 1997. Band Recovery Analysis and Survival Estimates for South Dakota Giant Canada goose Populations. M.S. Thesis. South Dakota State University. Brookings, SD.
- Hanson, H.C. 1965. The Giant Canada Goose. Southern Illinois University Press, Carbondale IL.
- Heinrich, J.W. and S.R. Craven. 1990. Evaluation of three damage abatement techniques for Canada geese. Wildlife Society Bulletin 18:405-410.
- Huxoll, C. 2015. South Dakota Game Report. Small Game, Upland Bird, and Migratory Game Bird Harvest Projections. South Dakota Department of Game, Fish, and Parks. Pierre, SD.
- Kruse, K.L. 2015. Central Flyway harvest and population survey data book. U.S. Fish and Wildlife Service, Lakewood CO.
- Lacey, J.R., K. Jamtgaard, L. Riggle, and T. Hayes. 1993. Impacts of big game on private land in south-western Montana: Landowner perceptions. Journal of Wildlife Management 46(1):31-37.

- Longmire, C.L. 2014. Wildlife on private lands: status report 2012. HD-8-13.AMS South Dakota Game, Fish and Parks, Pierre, South Dakota, USA.
- Naugle, D.E., J.S. Gleason, J.A. Jenks, K.F. Higgins, P.W. Mammenga, and S.M. Nusser. 1997. Factors Influencing Wetlands Use by Canada Geese. Wetlands. Vol. 17, No 4. 552-558.
- Radtke, T. 2008. Crop Damage by Resident Canada Geese in Eastern South Dakota. M.S. Thesis. South Dakota State University. Brookings, SD.
- Radtke, T. and C.D Dieter. 2010. Selection of Pathways to Foraging Sites in Crop Fields by Flightless Canada Geese. Human-Wildlife Interactions. 4(2) 202-206.
- Radtke, T.M. and C.D. Dieter. 2011. Canada goose crop damage abatement in South Dakota. Human-Wildlife Interactions 5:315-320.
- Reiter, D.K., M.W. Brunson, and R.H. Schmidt. 1999. Public attitudes toward wildlife damage management and policy. Wildlife Society Bulletin 27:746-758.
- Schaible, D., C.D. Dieter, R. Losco, and P. Mammenga. 2005. Quantifying crop damage by giant Canada geese in Day County, South Dakota, 2003. Proceedings of the South Dakota Academy of Science 84:259-264.
- Vaa, S.J., P. Mammenga, M. Grovijahn, J. Kanta, A. Lindbloom, R. Schauer, S. Lindgren, K. Fisk, T. Kirschenmann, C. Switzer, and C. Huxoll. 2010. South Dakota resident Canada goose management plan. South Dakota Game, Fish and Parks, Pierre, South Dakota, USA.
- Werner, S.J. and L. Clark. 2006. Effectiveness of a motion-activated laser hazing system for repelling captive Canada geese. Wildlife Society Bulletin 34:2-7.
- Werner, S.J., J.C. Carlson, S.K. Tupper, M.M. Santer, and G.M. Linz. 2009. Threshold concentrations of an anthraquinone-based repellent for Canada geese, red-winged blackbirds, and ring-necked pheasants.
- Werner, S.L, Gottlab, M., Dieter, C.D., and Stafford, J. D., Application strategy for anthraquinone-based repellent and the protection of soybeans. Human Wildlife Interactions 13(2): 308-316, Fall 2019
- USGS Patuxent Wildlife Research Center 2015. Game Bird Database. Laurel, MD.
- Warner, C.M., 2013. Evaluation of Various Foliar Sprays For Use As a Canada Goose Grazing Deterrent. M.S. Thesis. South Dakota State University. Brookings, SD.

- Zimmerman, G.S., T.J. Moser, W.L. Kendall, P.F. Doherty Jr., G.C. White, and F.D. Caswell. 2009. Factors influencing reporting and harvest probabilities in North American geese. Journal of Wildlife Management 73: 710-719.
- Zimpfer, N.L., W.E. Rhodes, E.D. Silverman, G.S. Zimmerman, and K.D. Richkus. 2015. Trends in Duck Breeding Populations 1955-2015. U.S. Fish and Wildlife Service Administrative Report. Division of Migratory Bird Management. Laurel, MD.

## Canada Goose Management Stakeholder Group

**Purpose** – The SD Game, Fish and Parks (SDGFP) "Canada Goose Management Stakeholder Group" is a diverse group of citizen stakeholders who have been asked to assist Department of Game, Fish and Parks Staff and the Game, Fish and Parks Commission in conducting a review of the broad range of issues affecting Canada goose management in South Dakota. The Canada Goose Management Stakeholder Group will assist SDGFP Staff and the SDGFP Commission by offering insight, ideas, and alternatives that could be considered in regard to the Department and Commission positions on various Canada goose management goals, strategies, challenges and related recreational opportunities.

**Objectives** – The basic objectives of the Canada Goose Management Stakeholder Group are to:

- Provide an additional link between the SDGFP Staff and the SDGFP Commission and the citizens we serve;
- Identify challenges and opportunities and develop ideas and suggestions regarding the range of issues affecting the management of Canada geese and associated recreation in South Dakota; and
- Promote communication, increased awareness and mutual understanding between and among the Stakeholder Group members regarding the diversity of Canada goose management challenges.

Scope of Authority – The Stakeholder Group will function in an advisory capacity only and will provide a discussion forum for members to share their personal perspective and the perspective of the group or organization they may represent on a diversity of issues related to Canada goose management. Members who serve on the Stakeholder Group do so solely in a volunteer capacity. The Stakeholder Group is granted no authority over rule-making or rule enforcement on public or private land, has no budgetary authority or authority over personnel management, nor is it granted any authority over any state or federal agency or non-governmental organization. The Stakeholder Group was assembled as an additional citizen participation opportunity but is not designed to supplant or curtail any other type of citizen participation or public involvement opportunities that may be further utilized by SDGFP.

Organizational Structure and Stakeholder Group Membership - The Stakeholder Group is comprised of a diverse group of citizen stakeholders who may represent a broad range of public interests in the management of Canada goose in South Dakota. Participants will attend 2 to 4 structured meetings to hear SDGFP Staff presentations and offer their ideas and perspectives on Canada goose management. The Stakeholder Group meetings will be facilitated by SDGFP staff or a third party facilitator hired by SDGFP.

Stakeholder Group Member Roles and Responsibilities – Working Group members will:

- Make a commitment to attend the scheduled Stakeholder Group meetings;
- Offer their thoughts and ideas and communicate with others in a respectful manner while maintaining an open mind with regard to the views and perspectives of other Working Group members, and;
- Serve as a sounding board and provide feedback and ideas to GFP Staff and the GFP Commission.

#### **SDGFP Staff Roles and Responsibilities** – SDGFP Staff will:

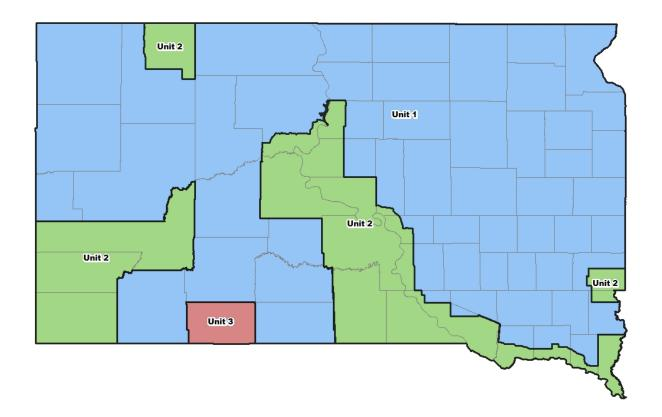
- Provide a diversity of information regarding Canada goose management to the Stakeholder Group;
- Serve the role of facilitator for the meetings, including keeping order, achieving the meeting agenda and providing a comfortable working atmosphere for Working Group members to share ideas and opinions;
- Schedule and arrange meeting room facilities, including providing all necessary communication related to the meetings;
- Listen attentively and respectfully to all viewpoints; and
- Gather meeting notes and make them available to the public via the SDGFP website.

**Meeting Guidelines and Communication** – The purpose of the Canada Goose Management Stakeholder Group is to provide a forum to promote understanding of Canada goose management issues and challenges from diverse perspectives, therefore voting or other similar methods will not be used to formulate final group consensus on issues discussed.

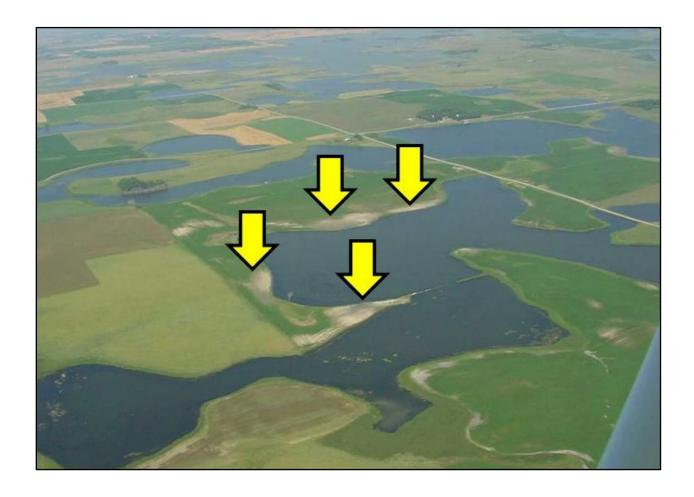
- Additional Open House meetings, citizen surveys or other public involvement techniques may be used as a means to share information and gather additional public input on any proposed changes in Canada goose management.
- Stakeholder Group members are encouraged to discuss and communicate with others about specific Canada goose management issues discussed at the Stakeholder Group meetings.

**Travel Expenditures** – Travel expenses (lodging, per diem and vehicle mileage) for Stakeholder Group members will be reimbursed in accordance with State Reimbursement Rules for those members who are not reimbursed by another organization or agency.

Appendix B. 2020 goose hunting season units.




Appendix C. Aerial photo illustrating Canada goose depredation around a wetland. Yellow arrows identify areas of crop damage.



# Appendix D. Special state Canada goose permit.

DEPARTMENT OF THE INTERIOR			
U.S. FISH AND WILDLIFE SERVICE SERVICE		2. AUTHORITY-STATUTES	
FEDERAL FISH AND WILDLIFE PERMIT		16 USC 703-712	
U.S. Fish and Wildlife Service			
Migratory Bird Permit Office			
P.O. Box 25486, DFC (60154) Denver, Colorado 80225-0486		REGULATIONS	
(303) 236-8171		50 CFR 13	
		50 CFR 21.26	
SOUTH DAKOTA DEPARTMENT OF GAME, FISH AND PARKS ATTN: KEITH FISK			
FOSS BUILDING			
523 EAST CAPITOL AVENUE		3. NUMBER MB023529-1 AMENDMENT	
PIERRE, SD 57501-3182		4 RENEWABLE	5 MAY COPY
U.S.A.		YES	YES
		NO	NO
		6. EFFECTIVE 06/13/2014	7_EXPIRES 03/31/2019
8 NAME AND TITLE OF PRINCIPAL OFFICER (If 41 is a business)	9. TYPE OF PERMIT		
KEITH FISK	SPECIAL STATE CANADA GO	OSE PERMIT	
WILDLIFE DAMAGE PROGRAM ADMINISTRATOR			
10 LOCATION WHERE AUTHORIZED ACTIVITY MAY BE CONDUCTED			
SOUTH DAKOTA			
II. CONDITIONS AND AUTHORIZATIONS:  A GENERAL CONDITIONS SET OUT IN SUBFART D OF 50 CPR 13. AND SPECIFIC CONDITIONS CONTAINED IN PEDERAL REGULATIONS CITED IN BLOCK #2 ABOVE. ARE HERBBY MADE PART OF THIS PERMIT. ALL ACTIVITIES AUTHORIZED HEREIN MUST BE CARRIED OUT IN ACCORD WITH AND FOR THE PURPOSES DESCRIBED IN THE APPLICATION			
SUBMITTED, CONTINUED VALIDITY, OR RENEWAL, OF THIS PERMIT IS SUBJECT TO COMPLETE AND TIMELY COMPLIANCE WITH ALL APPLICABLE CONDITIONS, INCLUDING THE FILING OF ALL REQUIRED INFORMATION AND REPORTS.			
B. THE VALIDITY OF THIS PERMIT IS ALSO CONDITIONED UPON STRICT OBSERVANCE OF ALL APPLICABLE FOREIGN, STATE, LOCAL, TRIBAL, OR OTHER FEDERAL LAW			
C. VALID FOR USE BY PERMITTEE NAMED ABOVE			
The following subpermittees are authorized: South Dakota Game, Fish and Parks, Wildlife Damage Specialist personnel and any other persons under the			
direct control of, under, contract to, or employed by the permittee only to the extent necessary in accomplishing the purpose authorized below. Submit a list of subpermittees with annual report.			
subpermittees with annual report.			
D. You and subpermittees are authorized to conduct resident Canada goose management and control activities to resolve or prevent injury to people or property and to contribute to human health and safety in accordance with the conditions specified in 50 CFR 21.26.			
Specifically, you are authorized per year to:			
(1) destroy up to two thousand five hundred (2,500) resident Canada goose (Branta canadensis) nests and the eggs therein;			
(2) capture and relocate up to three hundred (300) resident Canada geese (Branta canadensis) within the state of South Dakota and to other states on			
an annual basis; (3) lethally remove up to <b>nine thousand (9,000) resident Canada geese</b> ( <i>Branta canadensis</i> )*			
E. Any State employee or designated subpermittee must carry a legible copy of this permit and designation when exercising its authority.			
F. Permit amended to change Item 11D as identified by asterisk. *			
ADDITIONAL CONDITIONS AND AUTHORIZATIONS ALSO APPLY			
12. REPORTING REQUIREMENTS			
ANNUAL REPORT DUE: 01/31. You must submit an annual report to your Regional Migratory Bird Permit Office each year, even if you had no activity. Form:			
www.fws.gov/forms/3-202-10.pdf.			
ISSUED BY TITLE			DATE
CHIEF, MBPO, REGION 6			06/13/2014
( N01 ) ( N10)			

Appendix E. Electric fence successfully protecting a soybean field.



Appendix F. Small grain buffer strip between a soybean field and wetland.



Appendix G. Propane cannon used to haze geese away from a soybean field.



Appendix H. Admistrative Flyway boundries.

